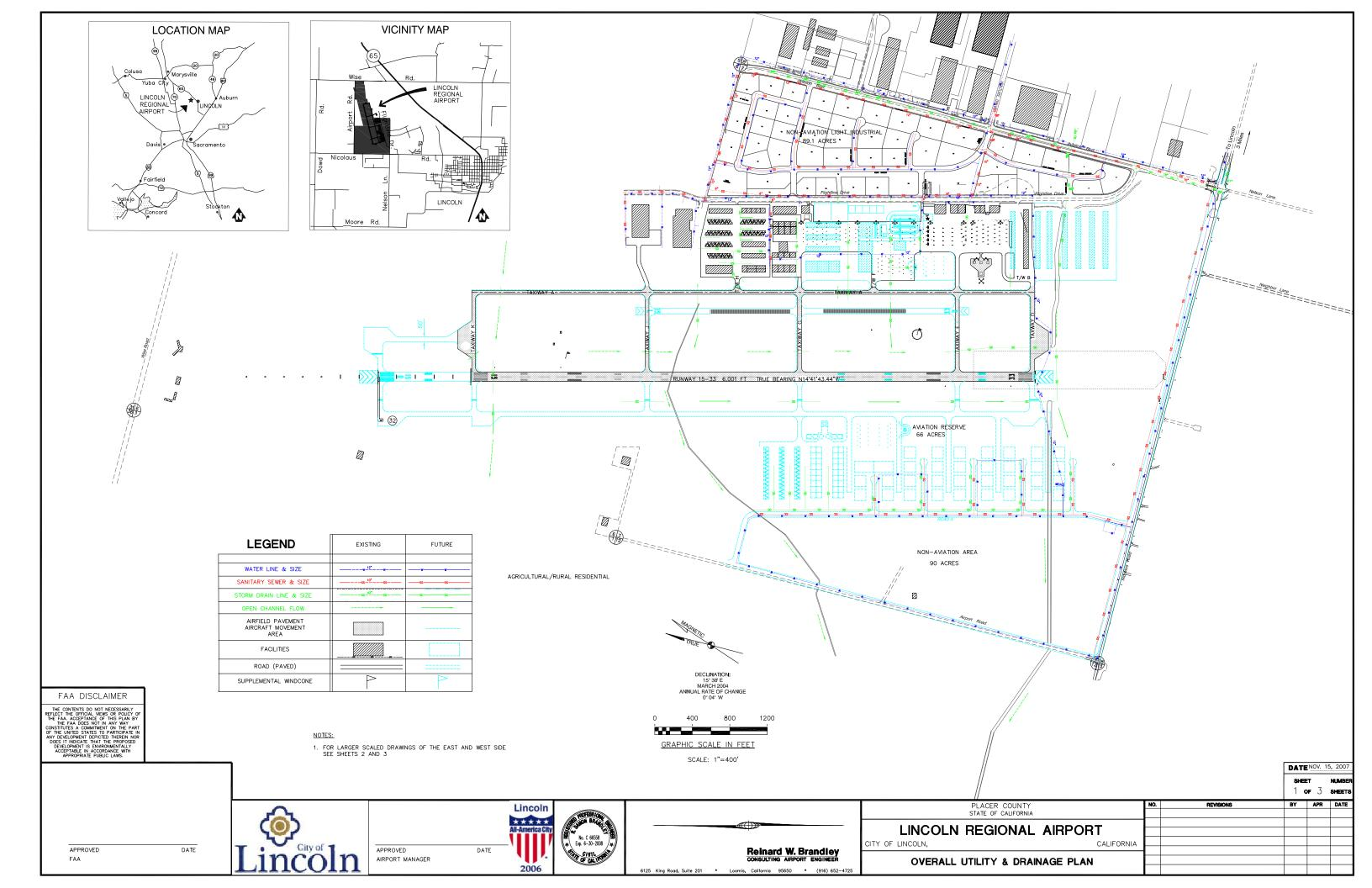
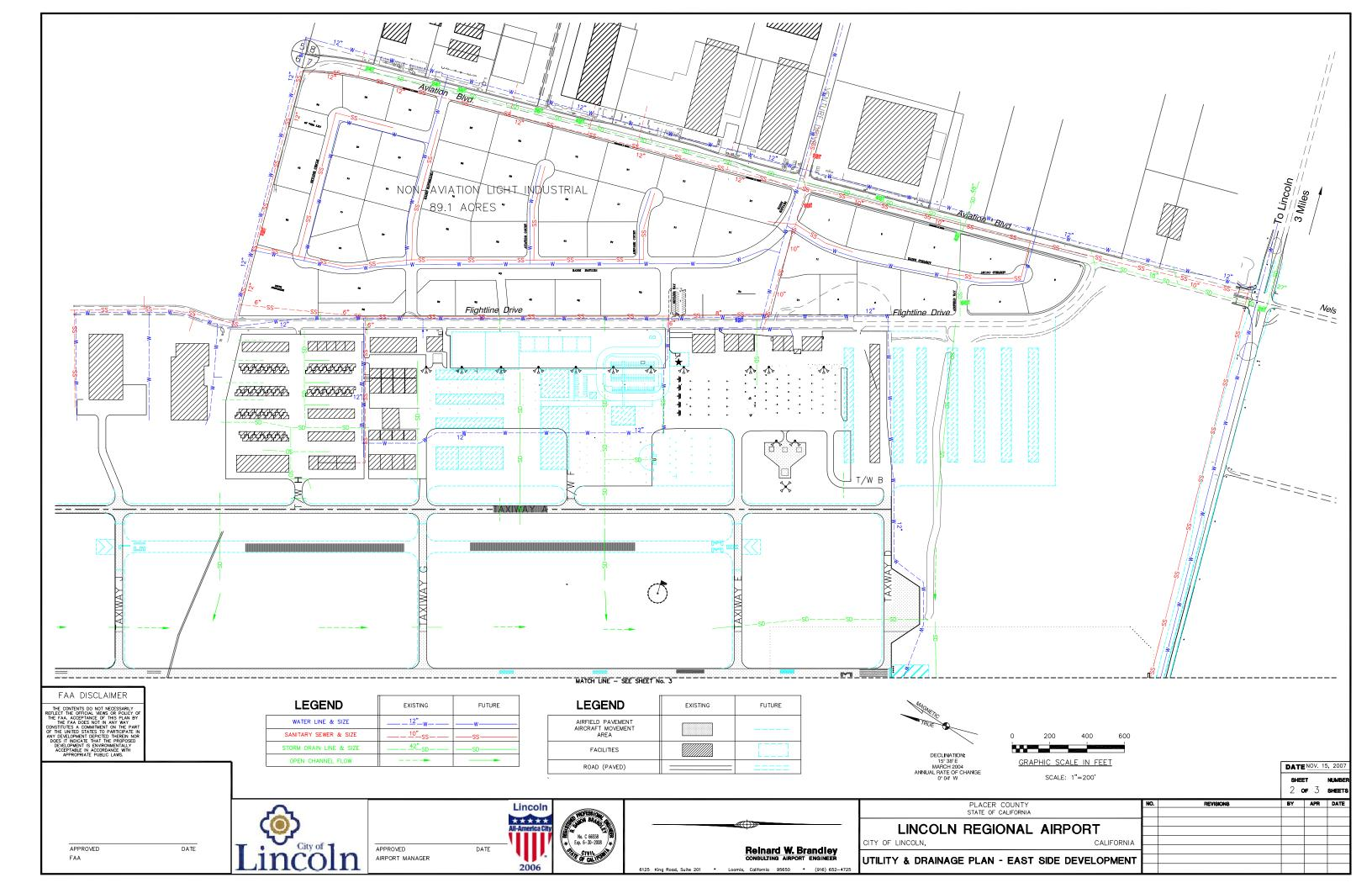
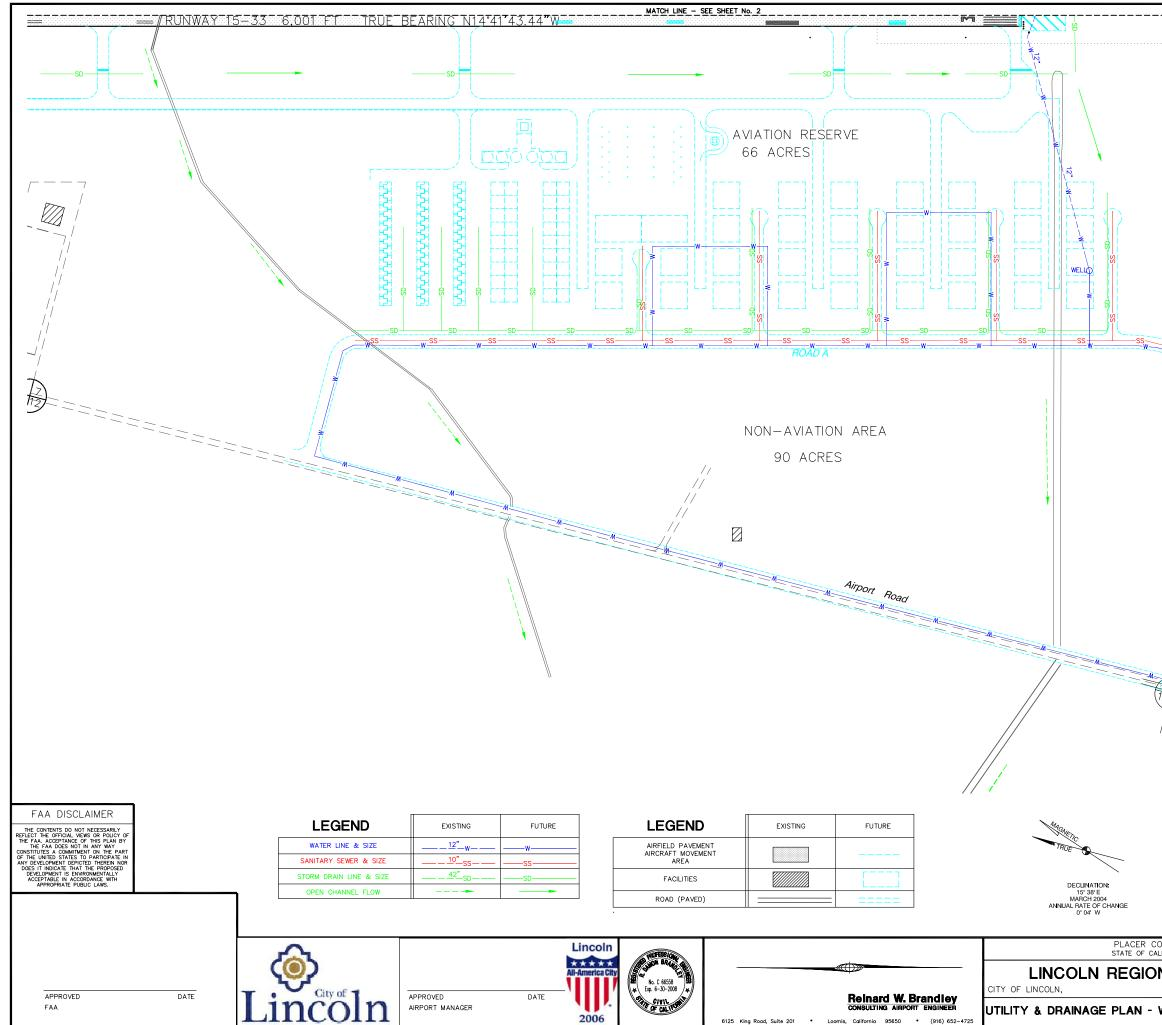
## CHAPTER 10. UTILITIES AND DRAINAGE

Preliminary Utility and Drainage Master Plans have been prepared to show extent and probable location of the major features. Detailed sizing and location of these utility and drainage lines will be finalized during design of each development. These plans are for the purpose of identifying location and extent of the major facilities.

The Preliminary Utility and Drainage Master Plans are included separately.







| NAL AIRPORT<br>CALIFORNIA | o<br>S<br>S<br>S<br>S<br>S<br>S<br>S<br>S<br>S<br>S<br>S<br>S<br>S |               |      |    |  |
|---------------------------|--|---------------|------|----|--|
| NAL AIRPORT               | GRAPHIC SCALE IN FEET  |               | SHEE | ET |  |
| NAL AIRPORT<br>CALIFORNIA |  | NO. REVISIONS |      |    |  |
|                           | ALIFORNIA  |               |      |    |  |
|                           |  |               |      |    |  |
|                           |  |               |      |    |  |
|                           |  |               |      |    |  |